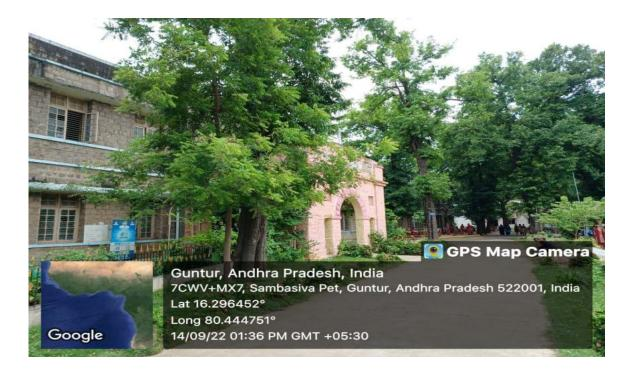



GOVERNMENT COLLEGE FOR WOMEN (A)

GUNTUR

INFRASTRUCTURE AVAILABLE IN THE COLLEGE









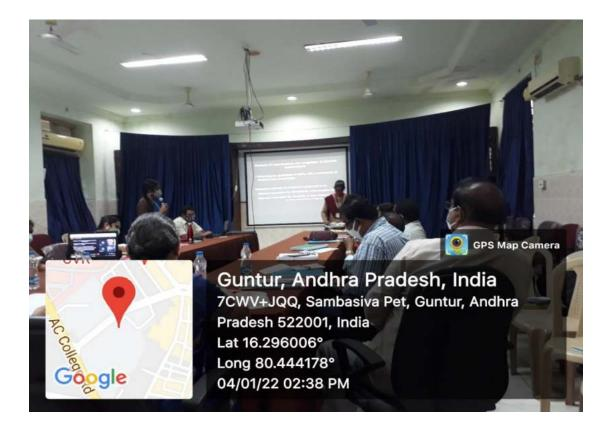


ASSEMBLY HALL





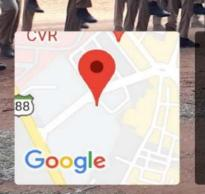
BOARD ROOM



GROUND







Google

Guntur, Andhra Pradesh, India 7CWV+JQQ, Sambasiva Pet, Guntur, Andhra Pradesh 522001, India Lat 16.296165° Long 80.44439° 06/01/22 04:11 PM

Son'L OPEN AIR THEATRE

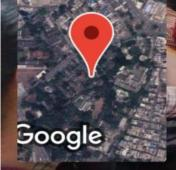
GPS Map Camera

GPS Map Camera

Guntur, Andhra Pradesh, India 7CWV+CJG, Sambasiva Peta Rd, Opp: AC College, Sambasiva Pet, Guntur, Andhra Pradesh 522001, India Lat 16.29599° Long 80.444245° 25/01/23 10:15 AM GMT +05:30

GALLERIES – 4 NOS

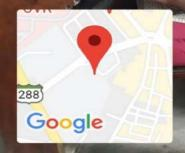
GPS Map Camera



Guntur, Andhra Pradesh, India 7CWV+CJG, Main Rd, opp. Womens College, Sambasiva Pet, Guntur, Andhra Pradesh 522001,

India Lat 16.295964° Long 80.444606° 24/01/23 03:38 PM GMT +05:30

GPS Map Camera



Guntur, Andhra Pradesh, India

Government junior college for girls campus, Sambasiva Pet, Guntur, Andhra Pradesh 522001, India Lat 16.295988° Long 80.444551° 27/01/22 03:52 PM











DIGITAL ROOMS





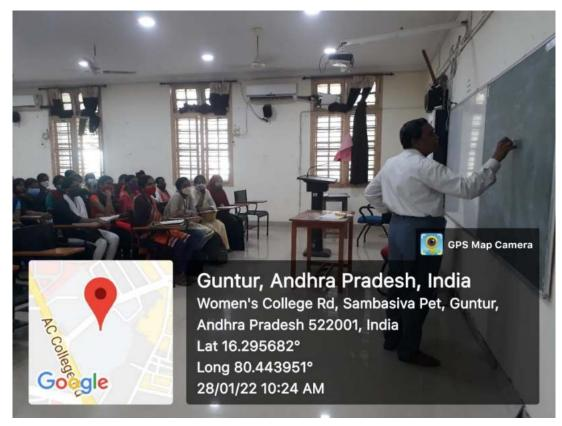








VIRTUAL CLASSROOMS













LABS

PHYSICS LAB

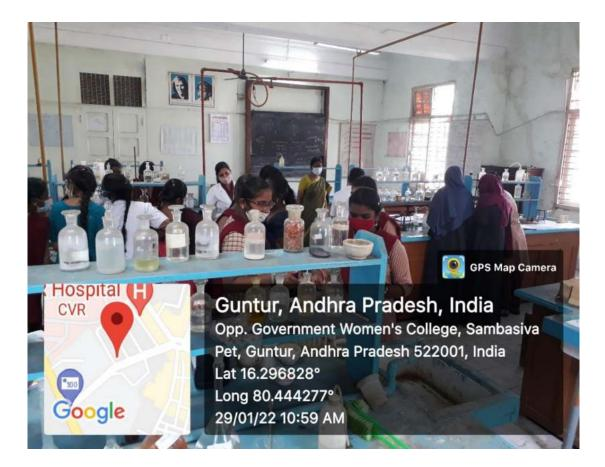







CHEMISTRY LAB



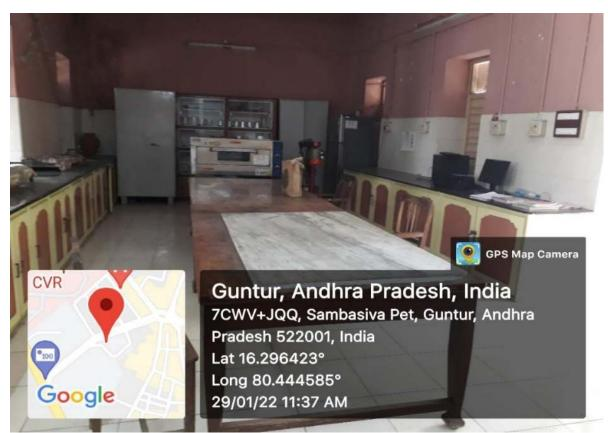






Guntur, Andhra Pradesh, India 7CWV+CJG, Sambasiva Peta Rd, Opp: AC College, Sambasiva Pet, Guntur, Andhra Pradesh 522001, India Lat 16.296115° Long 80.444434° 13/09/22 11:27 AM GMT +05:30

NUTRITION LAB





7CWV+JQQ, Sambasiva Pet, Guntur, Andhra Pradesh 522001, India

Latitude 16.2964815° Local 04:20:40 PM GMT 10:50:40 AM Longitude 80.4447245°

Altitude -47 meters Friday, 08-07-2022



7CWV+JQQ, Sambasiva Pet, Guntur, Andhra Pradesh 522001, India

Latitude 16.2964969°

Local 03:52:28 PM GMT 10:22:28 AM Longitude 80.4445775°

Altitude -46.9 meters Friday, 08-07-2022

ZOOLOGY LAB







CHEMISTRY LAB





ENGLISH LANGUAGE LAB





ONLINE LAB



JAWAHAR KNOWLWDGE CENTER



LIBRARY READING ROOM





COMPUTER SCIENCE LAB





BOOK STALL





LADIES WAITING ROOM





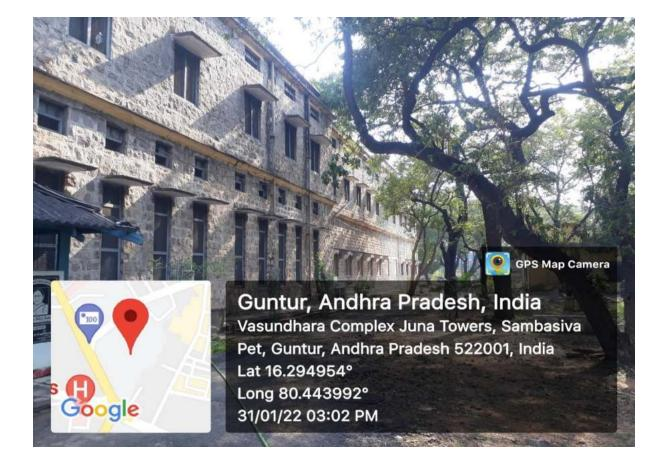
HOSTEL















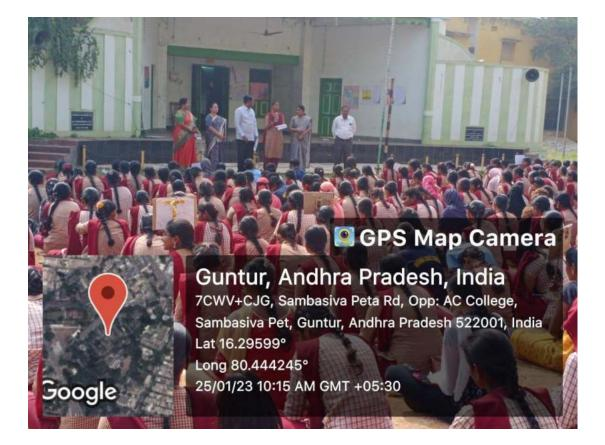
CANTEEN





CULTURAL VENUE





CYCLE STAND

